Massachusetts Cultural Resource Information System

Scanned Record Cover Page

Inventory No: SBR.87

Historic Name: Emery, Moses - Coffin, Jennie M. House

Common Name: Walker, Oren P. - Macmun, Anna M. House

Address: 89 Framingham Rd

City/Town: Southborough

Village/Neighborhood:

 Local No:
 76-53

 Year Constructed:
 r 1880

Architect(s):

Architectural Style(s): Victorian Eclectic

Use(s): Agricultural; Multiple Family Dwelling House; Single Family

Dwelling House

Significance: Agriculture; Architecture

Area(s):

Designation(s):

Roof: Asphalt Shingle

Building Materials(s): Wall: Wood Clapboard; Wood

Foundation: Stone, Uncut; Concrete Unspecified

The Massachusetts Historical Commission (MHC) has converted this paper record to digital format as part of ongoing projects to scan records of the Inventory of Historic Assets of the Commonwealth and National Register of Historic Places nominations for Massachusetts. Efforts are ongoing and not all inventory or National Register records related to this resource may be available in digital format at this time.

The MACRIS database and scanned files are highly dynamic; new information is added daily and both database records and related scanned files may be updated as new information is incorporated into MHC files. Users should note that there may be a considerable lag time between the receipt of new or updated records by MHC and the appearance of related information in MACRIS. Users should also note that not all source materials for the MACRIS database are made available as scanned images. Users may consult the records, files and maps available in MHC's public research area at its offices at the State Archives Building, 220 Morrissey Boulevard, Boston, open M-F, 9-5.

Users of this digital material acknowledge that they have read and understood the MACRIS Information and Disclaimer (http://mhc-macris.net/macrisdisclaimer.htm)

Data available via the MACRIS web interface, and associated scanned files are for information purposes only. THE ACT OF CHECKING THIS DATABASE AND ASSOCIATED SCANNED FILES DOES NOT SUBSTITUTE FOR COMPLIANCE WITH APPLICABLE LOCAL, STATE OR FEDERAL LAWS AND REGULATIONS. IF YOU ARE REPRESENTING A DEVELOPER AND/OR A PROPOSED PROJECT THAT WILL REQUIRE A PERMIT, LICENSE OR FUNDING FROM ANY STATE OR FEDERAL AGENCY YOU MUST SUBMIT A PROJECT NOTIFICATION FORM TO MHC FOR MHC'S REVIEW AND COMMENT. You can obtain a copy of a PNF through the MHC web site (www.sec.state.ma.us/mhc) under the subject heading "MHC Forms."

Commonwealth of Massachusetts
Massachusetts Historical Commission
220 Morrissey Boulevard, Boston, Massachusetts 02125
www.sec.state.ma.us/mhc

This file was accessed on:

Friday, July 08, 2016 at 12:52 PM



Assessor's number

USGS Ouad

Area(s)

Form Number

Massachusetts Historical Commission Massachusetts Archives Building 220 Morrissey Boulevard Boston, MA 02125

76-53

Marlborough

87, 656

Town Southborough

neighborhood or village)

89 Framingham Road

c Name Emery/Coffin House

Present _____dwelling

Driginal _____ dwelling

Construction <u>late 19th century</u>

maps: visual assessment

rm Gothic Revival cottage

ct/Builder ____unknown

Exterior Material:

Foundation rubble

Wall/Trim wood clapboard

Roof asphalt

Outbuildings/Secondary Structures long 2-car

early 20th-C. clapboard garage.

Major Alterations (with dates) ______none

Condition good

Moved [] no [x] yes Date <u>ca. 1896</u>

Acreage 1.47 acres

Setting On long through-street; new houses to


rear MDC woods to east. Large, open yard

with mature deciduous trees.



Sketch Map

Draw a map of the area indicating properties within it. Number each property for which individual inventory forms have been completed. Label streets, including route numbers, if any. Attach a separate sheet if space is not sufficient here. Indicate north.



MASS. HIST. COMM

Recorded by Forbes/Schuler, consultants

Organization Southborough Historical Commission

Date March, 2000

ARCHITECTURAL DESCRIPTION [] see continuation sheet

Describe architectural features. Evaluate the characteristics of this building in terms of other buildings within the community.

This attractive cottage is one of the more unusual nineteenth-century buildings in Southborough. It is one of only a handful with Gothic Revival accents--seen here in the scalloped verge-boarding at the gables and window crowns. Primarily a two-story gable-front cottage, the combination of that house type with the high, two-story southeast and rear wing with a shallow hipped roof is also unusual. It is likely that the wing was raised to a full two stories under a new roof. Finally, while the form and detail of the main part of the house are characteristic of cottages of the 1870s and 1880s, the rubble foundation is not seen in Southborough until late in the 1890s--an anomaly that is explained by its relocation in the mid-1890s, from the Sudbury Reservoir area to the east.

While the hip-roofed section dominates the south side of the house, the focal point of the north side is a large, steep cross gable, fronted by a one-story shed-roofed bay. A one-story ell on a concrete foundation at the rear of the house is a twentieth-century addition. The main facade is three bays wide, with a modern 6-panel door with narrow three-pane sidelights at the sidehall entry. Over the entry is a shallow hood trimmed with scalloped verge-boarding. This decorative feature is repeated at the 2-over-2-sash windows. The main cornice is unboxed, and trimmed with the same verge-boarding over a wide, double rake board. The house retains its narrow cornerboards.

A long, clapboard gable-roofed, one-story garage (#656) just north of the house may be converted from a former outbuilding. It has a vertical-board loft door in the main gable peak, over a pair of overhead paneled garage doors. Along the west side of the building are four small windows, which have the horizontally-oriented 2-over-2-sash windows popular in the Southborough area in the 1940s and 1950s.

HISTORICAL NARRATIVE [x] see continuation sheet

Explain history of the building. Explain its associations with local (or state) history. Include uses of the building, and the role(s) the owners/occupants played within the community.

According to local sources, this house was moved from the reservoir area prior to the building of the Metropolitan Waterworks dam a short distance to the east in the mid-1890s--a tremendous public works project which inundated nearly two thousand acres of farmland in Southborough for the Sudbury Reservoir. A house is shown at this location on the map of 1870, however, when it was owned by farmer Moses Emery, owner and occupant of the house next door at 103 Framingham Road. If the theory about the moving of the house is not correct, and 89 Framingham Road, or part of it, is the house shown in 1870, it may have been built in that year, as Moses Emery is listed as owning an unfinished house on the 1870 assessor's records. Moses Emery died in 1873 at the age of 62, and it is possible that he never finished the house that was here. A house is listed as belonging to Sarah E. Emery, apparently his widow, in 1897, along with a barn and a farm of thirty acres.

The map of 1898 shows J.M. Coffin as the owner. This may be Jennie M. Coffin, who had a half acre of land taken for the reservoir. She also owned a former house on the reservoir land that was apparently moved. (The Coffin House was a gable-front cottage. Its facade had a similar arrangement, although the roof eaves were boxed, with returns on the gable end. If that is this house, it would have acquired a different roof, and its side ell would have been reconfigured, had its roof raised, and lost its porch).

[] Recommended for listing in the National Register of Historic Places. If checked, a completed National Register Criteria Statement form is attached.

INVENTORY FORM CONTINUATION SHEET

Community

Property

Southborough

89 Framingham Road

Massachusetts Historical Commission Massachusetts Archives Building 220 Morrissey Boulevard Boston, Massachusetts 02125

Area(s)

Form No. 87, 656

HISTORICAL SIGNIFICANCE, cont.

According to some unsigned notes in the Southborough Historical Commission files (possibly by Mrs. Ed Nichols), Oren P. Walker, who bought and sold considerable real estate in the vicinity of Framingham Road and East Main Street, had acquired this house sometime prior to 1907, when he sold it to Anna M. Macmun. Later owners were K. P. O'Donnell, Margaret A. Dwyer, Eliza P. Richardson, Donald Blood, Edward W. Newton, and John Toomey.


BIBLIOGRAPHY and/or REFERENCES [] see continuation sheet

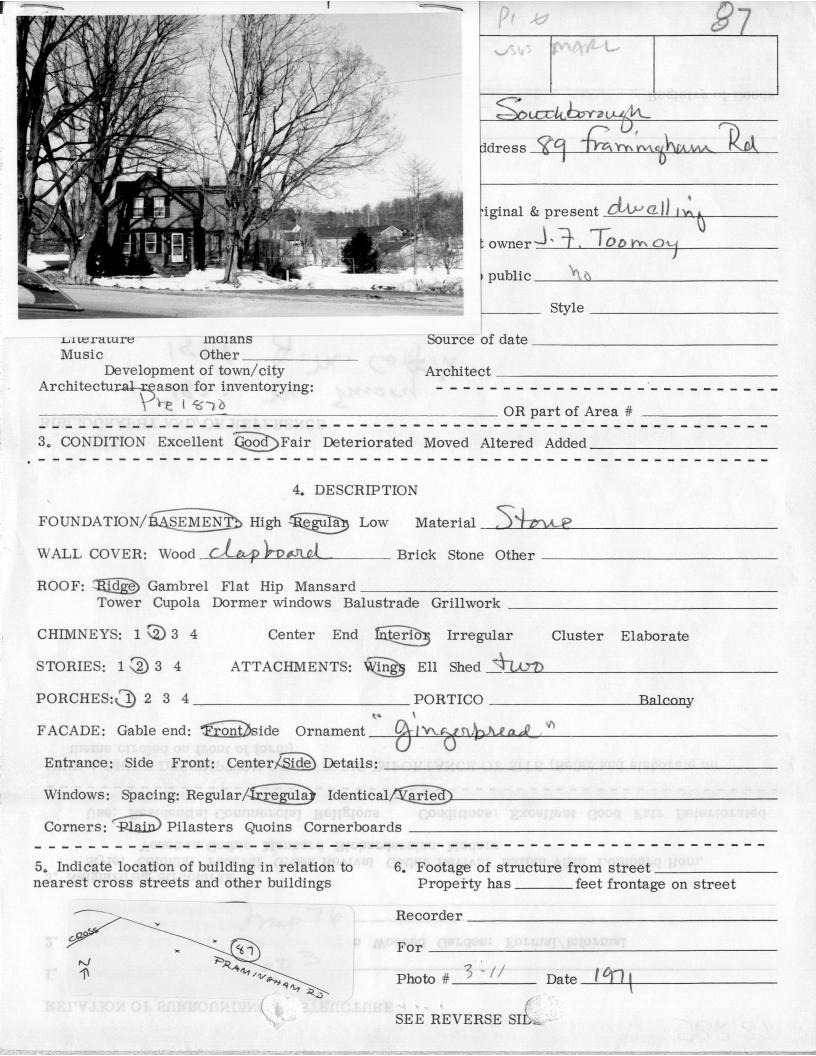
Maps and Atlases: 1870 (M. E.); 1898 (JM Coffin).

Town of Southborough: Vital Records; Annual Reports and Assessor's Reports, various dates.

Old Southborough: a Photographic Essay. Southborough Historical Society, 1981.

Southborough Historical Commission files.





2. Landscape Features: Agriculture Open Wooded Garden: Formal/Informal Predominant features Landscape architect 3. Neighboring Structures Style: Colonial Federal Greek Revival Gothic Revival Italian Villa Lombard Rom. Venetian Gothic Mansard Richardsonian Modern	
Windows: Spacing: Megular Arrigania) Identical.	
GIVE A BRIEF DESCRIPTION OF HISTORIC IM theme circled on front of form)	
ACADE: Cable end: "Light of lothi"	Streetsburge "
ORCHES: 3 2 3 4	
TORIES: 1 3 3 4 ATTACHMENTS: NIN	D in spec 11.70
HIMNEYS: 1 3 4 - Center End Int	eriog Dregular Chaster Elaborate
OOF: Bidgo Camerel Flat Hip Mansard Fewer Cuppla Lormer Windows Balush	
ALL COVER: Wood Clapkeard	
	Material JAZAR
4. DESCRIPT	
~~~~~~~~~~~~~~~~~~~~~~~~~~~~~~~~~~~~~~~	
CONDITION Excellent Good Fair Deferiora	
BIBLIOGRAPHY AND/OR REFERENCE	
1820 M. Frace 1498 J.M. Co	4
1808 J.M. Co	offin
Government Religion/philosophy Literature indians	Source of data
Art/Sculpture Travel/communication Education Military Affairs	
Scholar Commerce/Industry Agriculture Science/Invention	Open to public 100
following themes: (see also reverse side)	Present owner J. T. Toom out
Building has historical connection with the	Use: original & present Charling
Town Commonwealth Nation	Name
RESTRICTIONS	Street address A Warmany June 1964