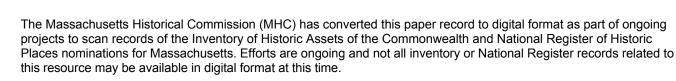
Massachusetts Cultural Resource Information System Scanned Record Cover Page

Inventory No: Historic Name:	SBR.287 Valard, A. House	
Common Name: Address:	3 Valade Ct	
City/Town:	Southborough	
Village/Neighborhood:	Southville	DEMOLISHED
Local No:	277-2-51; 2-51	
Year Constructed:	c 1890	
Architect(s):		
Architectural Style(s):	No style	
Use(s):	Single Family Dwelling House	
Significance:	Architecture	
Area(s):	SBR.B: Southville	
Designation(s):		
Building Materials(s):	Roof: Asphalt Shingle Wall: Wood Shingle; Wood; Wood Clapboard Foundation: Concrete Cinderblock	



The MACRIS database and scanned files are highly dynamic; new information is added daily and both database records and related scanned files may be updated as new information is incorporated into MHC files. Users should note that there may be a considerable lag time between the receipt of new or updated records by MHC and the appearance of related information in MACRIS. Users should also note that not all source materials for the MACRIS database are made available as scanned images. Users may consult the records, files and maps available in MHC's public research area at its offices at the State Archives Building, 220 Morrissey Boulevard, Boston, open M-F, 9-5.

Users of this digital material acknowledge that they have read and understood the MACRIS Information and Disclaimer (http://mhc-macris.net/macrisdisclaimer.htm)

Data available via the MACRIS web interface, and associated scanned files are for information purposes only. THE ACT OF CHECKING THIS DATABASE AND ASSOCIATED SCANNED FILES DOES NOT SUBSTITUTE FOR COMPLIANCE WITH APPLICABLE LOCAL, STATE OR FEDERAL LAWS AND REGULATIONS. IF YOU ARE REPRESENTING A DEVELOPER AND/OR A PROPOSED PROJECT THAT WILL REQUIRE A PERMIT, LICENSE OR FUNDING FROM ANY STATE OR FEDERAL AGENCY YOU MUST SUBMIT A PROJECT NOTIFICATION FORM TO MHC FOR MHC'S REVIEW AND COMMENT. You can obtain a copy of a PNF through the MHC web site (www.sec.state.ma.us/mhc) under the subject heading "MHC Forms."

Commonwealth of Massachusetts Massachusetts Historical Commission 220 Morrissey Boulevard, Boston, Massachusetts 02125 www.sec.state.ma.us/mhc


FORM B - BUILDING

Assessor's Number

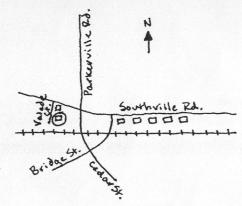
277/2/51

USGS Quad

Massachusetts Historical Commission 80 Boylston Street Boston, Massachusetts 02116



any. Circle and number the inventoried building. Indicate north.



Recorded by Barbara Putnam and Rachel Smith

Organization_Timelines, Inc.

Date (month/year)_1/95

Marlborough 287 Town Southborough Place (neighborhood or village) Southville Address 3 Valade Court Historic Name Uses: Present Residence Original Residence Date of Construction ca. 1860 Source Town Assessor's Office Style/Form_____ Architect/Builder_____ Exterior Material: Foundation_Concrete Wall/Trim_Wood shingle_____ Roof Asphalt shingle Outbuildings/Secondary Structures_____ Major Alterations (with dates)_____ Condition_Poor □ yes Date_____ Moved □ no Acreage ___26 acres Setting In a quasi-residential area, north of the Boston and

DEMOLISHED

Form Number

Area(s)

Worcester Railroad.

Follow Massachusetts Historical Commission Survey Manual instructions for completing this form.

BUILDING FORM

Describe architectural features. Evaluate the characteristics of this building in terms of other buildings within the community.

Rising one-and-a-half stories from a concrete-block foundation, 3 Valade Court is a side-gable residence. Being four bays deep, this building has retained its original windows, sills, and surrounds. It has an enclosed, wrapped porch with a hip roof and a flat-roof extension to the west. One exterior brick chimney lies on the north side of the building, The exterior material is wood shingle on a wood frame and the gable roof is covered with asphalt shingles. This building is in poor condition and lies in a small residential area.

HISTORICAL NARRATIVE Get see continuation sheet

Discuss the history of the building. Explain its associations with local (or state) history. Include uses of the buildings, and the role(s) the owners/occupants played within the community.

3 Valade Court was constructed during the Early Industrial Period (1830-1870) when Southborough's population increased as the Boston and Worcester Turnpike and the Boston and Worcester Railroad provided a means of transporting industry from Boston to more rural areas in Massachusetts. Agriculture remained a large portion of Southborough's economy, but industrial villages arose in Southville and Cordaville, spurring the construction of residential buildings that served to house the growing population in the town.

BIBLIOGRAPHY and/or REFERENCES see continuation sheet

Bailey, O.H.

1887 Map of Southville and Cordaville, Massachusetts. On file at the State House: Special Collections.

Massachusetts Historical Commission

1983 Reconnaissance Survey Report: Southborough. Massachusetts Historical Commission, Boston.

□ Recommended for listing in the National Register of Historic Places. *If checked, you must attach a completed National Register Criteria Statement Form.*

SBR. 287