# Massachusetts Cultural Resource Information System

### Scanned Record Cover Page

Inventory No: SBR.109

**Historic Name:** Brown, Oakes P. House

Common Name: Hobbs, W. J. C. - Cook, Charles E. House

Address: 153 Southville Rd

City/Town: Southborough

Village/Neighborhood: Southville

Local No: 2-55

Year Constructed: r 1845

Architect(s):

Architectural Style(s): Greek Revival; Italianate

Use(s): Agricultural; Multiple Family Dwelling House; Poultry Farm;

Single Family Dwelling House

Significance: Agriculture; Architecture

Area(s): SBR.B: Southville

Designation(s):

**Building Materials(s):** 

Roof: Asphalt Shingle Wall: Vinyl Siding; Wood

Foundation: Brick; Stone, Cut; Granite



The Massachusetts Historical Commission (MHC) has converted this paper record to digital format as part of ongoing projects to scan records of the Inventory of Historic Assets of the Commonwealth and National Register of Historic Places nominations for Massachusetts. Efforts are ongoing and not all inventory or National Register records related to this resource may be available in digital format at this time.

The MACRIS database and scanned files are highly dynamic; new information is added daily and both database records and related scanned files may be updated as new information is incorporated into MHC files. Users should note that there may be a considerable lag time between the receipt of new or updated records by MHC and the appearance of related information in MACRIS. Users should also note that not all source materials for the MACRIS database are made available as scanned images. Users may consult the records, files and maps available in MHC's public research area at its offices at the State Archives Building, 220 Morrissey Boulevard, Boston, open M-F, 9-5.

Users of this digital material acknowledge that they have read and understood the MACRIS Information and Disclaimer (http://mhc-macris.net/macrisdisclaimer.htm)

Data available via the MACRIS web interface, and associated scanned files are for information purposes only. THE ACT OF CHECKING THIS DATABASE AND ASSOCIATED SCANNED FILES DOES NOT SUBSTITUTE FOR COMPLIANCE WITH APPLICABLE LOCAL, STATE OR FEDERAL LAWS AND REGULATIONS. IF YOU ARE REPRESENTING A DEVELOPER AND/OR A PROPOSED PROJECT THAT WILL REQUIRE A PERMIT, LICENSE OR FUNDING FROM ANY STATE OR FEDERAL AGENCY YOU MUST SUBMIT A PROJECT NOTIFICATION FORM TO MHC FOR MHC'S REVIEW AND COMMENT. You can obtain a copy of a PNF through the MHC web site (www.sec.state.ma.us/mhc) under the subject heading "MHC Forms."

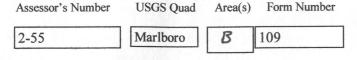
Commonwealth of Massachusetts
Massachusetts Historical Commission
220 Morrissey Boulevard, Boston, Massachusetts 02125
www.sec.state.ma.us/mhc

This file was accessed on:

### FORM B – BUILDING


MASSACHUSETTS HISTORICAL COMMISSION MASSACHUSETTS ARCHIVES BUILDING 220 MORRISSEY BOULEVARD

BOSTON, MASSACHUSETTS 02125



#### Town SOUTHBOROUGH

Southville Place (neighborhood or village)



153 Southville Road

Name P. Brown House

esent residential

riginal residential

ca. 1840s Construction

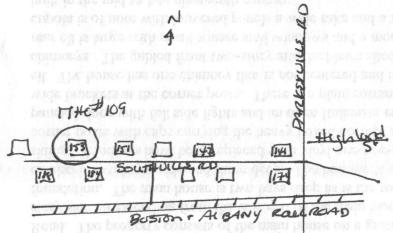
maps and visual analysis

rm Greek Revival/Italianate side gable form

t/Builder unknown

Sketch Map

Draw a map showing the building's location in relation to the nearest cross streets and/or major natural features. Show all buildings between inventoried building and nearest intersection or natural feature. Label streets including route numbers, if any. Circle and number the inventoried building. Indicate north.



Recorded by Schuler/Forbes

**Organization** Southborough Historical Commission

Date (month / year) V03100

JUL 0 3 2000

Foundation stone and brick

vinyl siding Wall/Trim

Roof asphalt

Outbuildings/Secondary Structures attached vinyl covered barn on brick foundation with cupola and tall spire finial atop cupola with louvered vented sides.

Major Alterations (with dates) Siding - since 1971

Condition fair (siding) / good

Moved on u yes Date n/a

Acreage 6.39 acres

Setting In village of Southville on main east-west route that parallels railroad. Large lot with acreage behind barn, white picket fence lining roadside property boundary, large mature trees, village setting among many mid 19th c. dwellings.

#### **BUILDING FORM**

ARCHITECTURAL	<b>L DESCRIPTION</b>	see continuation sheet
---------------	----------------------	------------------------

Describe architectural features. Evaluate the characteristics of this building in terms of other buildings within the community.

This is the only five-bay, two and one-half story side gable dwelling with attached barn in the village of Southville and has an agrarian farmhouse look to it unlike all the of the end gable cottages lining Southville Road. The property consists of the main house on a granite block foundation, a two-story rear ell, and a two-story side ell extending from the east end of the main block also on granite, and an attached barn with a brick foundation. The main house is two bays deep as is the rear ell although only one window bay is shown. The side ell also is two bays wide and three deep. The house ells and barn, all attached, have been covered with vinyl siding. Windows have been replaced with vinyl one-one-one sash. Exposed trim includes the wide paneled corner posts with caps carrying the heavy boxed cornice and returns. The centered Greek Revival entrance has a paneled door with full side lights and an open Italianate entrance porch with paired cornice brackets and open wide brackets at the corner posts. There is a plain entrance porch built into the L formed by the house and side ell. The house has one chimney that is not centered and is behind the ridge, in the expected position for twin chimneys. The gabled front two-story attached barn sited behind the house and perpendicular to the two-story rear ell is large with small square stall windows and a modern window on the south exposed side. The square cupola is of note with louvered panels a wide rake and a tall finial. This barn may have been a cow barn when built in the mid to late nineteenth century.

#### HISTORICAL NARRATIVE see continuation sheet

Discuss the history of the building. Explain its associations with local (or state) history. Include uses of the building, and the role(s) the owners/occupants played within the community.

The village of Southville was established with the coming of the Boston and Albany Railroad in the 1830s and the construction of a railroad depot near Parkerville and Southville Roads by 1840. By 1850 there were two substantial factories, one a boot and shoe manufactory and the other a cotton and wool mill. The P. Brown House, named for the first known owner in 1856, is the only property in the village that reminds us of the early agrarian community in most of Southborough. The lot has more frontage and much more land than all surrounding properties from the nineteenth century. Although the property has lost much of its original fabric it retains its size and massing and its evolutionary pattern with ells and attached barn. The first known owner, P. Brown, probably refers to Oakes P. Brown who in 1850 had a shoe nail manufactory and in 1860 was assessed for \$2000 worth of real estate, the same assessment as Thomas Boyd for the significant house across the street at 188 Southville Road. By 1870 W. J. C. Hobbs was the owner of the five-acre farm with house and barn, two cows and one pig and by the 1880s he had increased his farm to six acres. The large Italianate barn had been built and attached to the house by 1887 according to the Bailey Lithograph. At that time the side ell was onestory only. By 1897 the property was owned by Charles E. Cook, Julia A. Cook, probably his wife, was the only Cook assessed for a similar property. She was assessed for nine acres with a house, barn and four hen houses. Further research is necessary to determine who owned the property after 1881 and prior to 1897. Former survey efforts identify Frank Hyde and Dr. Gane with the residence in the twentieth century. In the early 1910s Frank Hyde was a shoeworker living on Prentiss Street and probably related to Edward A. Hyde who had given up farming at the turn of the century and gone into real estate also living on Prentiss Street. Additional research is necessary to determine whether Hyde lived here and what the occupations of residents of this important Southville property were.

#### INVENTORY FORM CONTINUATION SHEET

Town SOUTHBOROUGH

Property Address
153 SOUTHVILLE ROAD
Area(s) Form No.

109	11.34
107	

MASSACHUSETTS HISTORICAL COMMISSION MASSACHUSETTS ARCHIVES BUILDING 220 MORRISSEY BOULEVARD BOSTON, MASSACHUSETTS 02125

#### **BIBLIOGRAPHY and/or REFERENCES**

see continuation sheet

Assessors Reports: 1860, 1870, 1881, 1894, 1897.

Atlases/Maps: 1857 (P. Brown), 1870 (W. J. Hobbs), 1898 (C.E. Cook)

Bailey, O.H. "Southville and Cordaville", Lithograph, 1887.

Directories: 1900, 1903, 1905.

Noble, Richard. Fences of Stone, 1990.

Recommended for listing in the National Register of Historic Places. If checked, you must attach a completed National Register Criteria Statement form.

MASSACHUSETTS HISTORICAL COMMISSION MASSACHUSETTS ARCHIVES BUILDING 220 MORRISSEY BOULEVARD BOSTON, MASSACHUSETTS 02125 Community Property Address
SOUTHBOROUGH 153 SOUTHVILLE RD.

Area(s)		Form No.
В	109	

## National Register of Historic Places Criteria Statement Form

Check all that apply:
☐ Individually eligible ☐ Eligible <b>only</b> in a historic district
□ Contributing to a potential historic district  □ Potential historic  □ Potential his
Criteria: 🛛 A 🗌 B 🖾 C 🗍 D
Criteria Considerations:
Statement of Significance bySchuler/Forbes, Consultants  The criteria that are checked in the above sections must be justified here.

The P. Brown House is eligible for listing on the National Register as part of a Southville Historic District for its representation of a mid-nineteenth century farm house with large attached barn near the center of the manufacturing village of Southville. The property's architecture and historical association with the development of Southville contribute to the importance of the district. This property retains integrity of location, setting, design, workmanship, association, and feeling.

	Southborough  ddress 153 Southville Rd  riginal & present dwelling  towner Taxbaars? Lidolfi  public W	
Literature muians Music Other	source of date	
Development of town/city	Architect	
Architectural reason for inventorying:	OR part of Area #	
	d Moved Altered Added Side Wing	
FOUNDATION/BASEMENT: High Regular Low WALL COVER: Wood Clapboard  ROOF: Ridge Gambrel Flat Hip Mansard  Tower Cupola Dormer windows Balustra  CHIMNEYS: 1 2 3 4 Center End Inter  STORIES: 1 2 3 4 ATTACHMENTS: Wings	Material Brick - Stone  Brick Stone Other  de Grillwork  rior Irregular Cluster Elaborate	
PORCHES: 1 2 3 4	PORTICO over door Balcony	
FACADE: Gable end: Front/side Ornament		
Entrance: Side Front: Center Side Details:		
Windows: Spacing: Regular/Irregular Identical/Varied Success addition		
Corners: Plain Pilasters Quoins Cornerboards		
nearest cross streets and other buildings  R  WEST BORD LINE  Y  SDUTTIVILLE RD  P	Footage of structure from street	

RELATION OF SURROUNDING STRUCTURE	SBR.109
1. Outbuildings	neyo # 2 3 A Mais Date 1071
2. Landscape Features: Agriculture Open Wood Predominant features Landscape architect	5 to Qualifier to
3. Neighboring Structures Style: Colonial Federal Greek Revival Got Venetian Gothic Mansard Richardso	hic Revival Italian Villa Lombard Rom.
	Conditions: Excellent Good Fair Deteriorated
Windows: Spacing: Regular/Irregular Identical/V	avled - 75% a.p. #17.8.2455 c.n.y
GIVE A BRIEF DESCRIPTION OF HISTORIC IMPO	ORTANCE OF SITE (Refer and elaborate on
	PORTICO ALLA ALUX- Balcony
STORIES: 1 3 4 ATTACHMENTS: Wings	
CHIMNEYS: D 2 8 4 - Center End Inter	
ROOF: Aldrey Gambrel Flat Hip Mansard Tower Cupola Dormer Madows Balustrac	
BIBLIOGRAPHY AND/OR REFERENCE	Moved Altered Added State Many
Architectum Te 18 10 in the 9 2 cm.	
1898 C. E. COOK	
Education & Affairs	
Valentine Frank Hyde	
Derby	
Building has his Dati of Gane ith the following themes: (see also reverse side)	Use: original & present Clertlung
Town Commonwealth Nation	
Le this building historically significant to:	Street address x 2/3 s x costuck (2) Kak

Original Owner: \_\_\_\_\_\_\_ Deed Information: Book Number 4500 Page \_\_\_\_\_ Registry of Deeds